

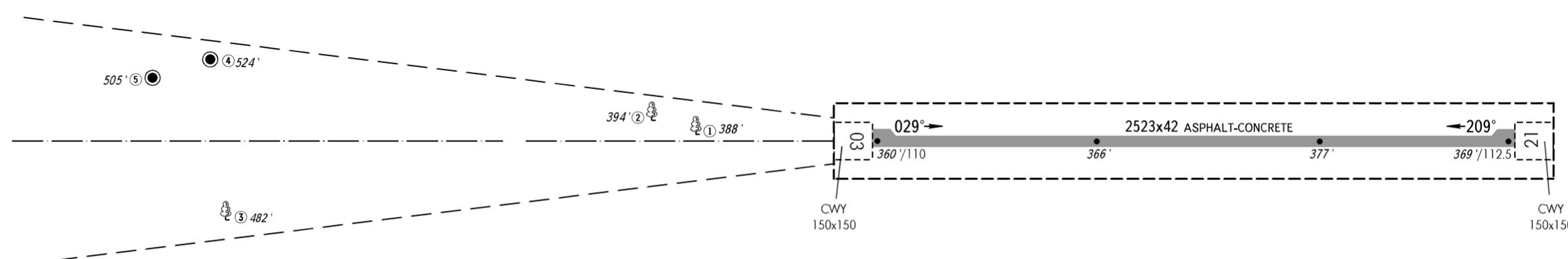
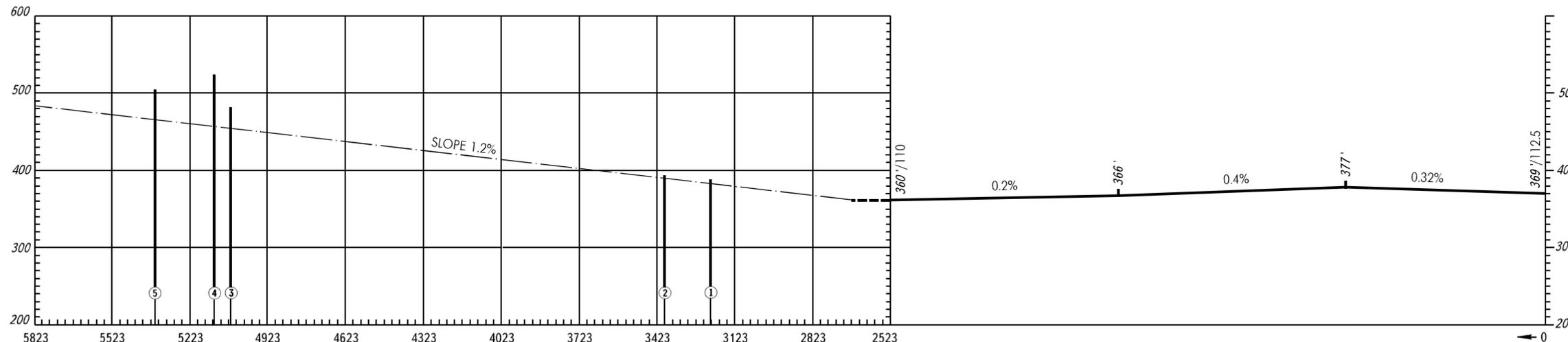
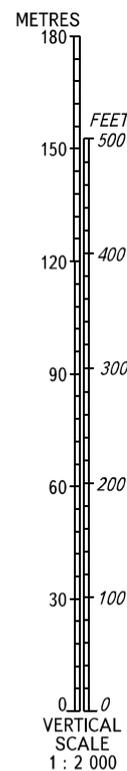
AERODROME OBSTACLE
CHART - ICAO

TYPE **A** (OPERATING LIMITATIONS)

DIMENSIONS IN METRES, ELEVATIONS IN FEET AND METRES

MAGNETIC VARIATION 13°E (2021)

DECLARED DISTANCES	
TAKE-OFF RUN AVAILABLE	RWY 21 2523
TAKE-OFF DISTANCE AVAILABLE	2673
ACCELERATE-STOP DISTANCE AVAILABLE	2523
LANDING DISTANCE AVAILABLE	2523



LEGEND	
IDENTIFICATION NUMBER	①
POLE, TOWER, SPIRE, ANTENNA, ETC	●
TREE	🌳

